# **Spatio-Temporal Data Types:**

# An Approach to Modeling and Querying

# **Moving Objects in Databases\***

Martin Erwig <sup>1</sup>
Ralf Hartmut Güting <sup>1</sup>
Markus Schneider <sup>1</sup>
Michalis Vazirgiannis <sup>1+2</sup>

1) Praktische Informatik IV Fernuniversität Hagen D-58084 Hagen GERMANY 2) Computer Science Division
Dept. of Electr. and Comp. Engineering
National Tech. University of Athens
Zographou, Athens, 15773
GREECE

**Abstract:** Spatio-temporal databases deal with geometries changing over time. In general, geometries cannot only change in discrete steps, but continuously, and we are talking about moving objects. If only the position in space of an object is relevant, then *moving point* is a basic abstraction; if also the extent is of interest, then the *moving region* abstraction captures moving as well as growing or shrinking regions. We propose a new line of research where moving points and moving regions are viewed as three-dimensional (2D space + time) or higher-dimensional entities whose structure and behavior is captured by modeling them as abstract data types. Such types can be integrated as base (attribute) data types into relational, object-oriented, or other DBMS data models; they can be implemented as data blades, cartridges, etc. for extensible DBMSs. We expect these spatio-temporal data types to play a similarly fundamental role for spatio-temporal databases as spatial data types have played for spatial databases. The paper explains the approach and discusses several fundamental issues and questions related to it that need to be clarified before delving into specific designs of spatio-temporal algebras.

Revised Version, January 28, 1999

In: GeoInformatica Vol. 3, No. 3, to appear.

\_

<sup>\*</sup> This research was supported partially be the CHOROCHRONOS project, funded by the EU under the Training and Mobility of Researchers Programme, contract no. ERB FMRX-CT96-0056.

## 1 Introduction

In the past, research in spatial and temporal data models and database systems has mostly been done independently. Spatial database research has focused on supporting the modeling and querying of geometries associated with objects in a database [Gü94]. Temporal databases have focused on extending the knowledge kept in a database about the current state of the real world to include the past, in the two senses of "the past of the real world" (*valid time*) and "the past states of the database" (*transaction time*) [TCG+93]. Nevertheless, many people have felt that the two areas are closely related, since both deal with "dimensions" or "spaces" of some kind, and that an integration field of "spatio-temporal databases" should be studied¹ and would have important applications. The question is, what the term *spatio-temporal database* really means.

Clearly, when we try an integration of space and time, we are dealing with *geometries changing over time*. In spatial databases, three fundamental abstractions of spatial objects have been identified: A *point* describes an object whose location, but not extent, is relevant, e.g. a city on a large scale map. A *line* (meaning a curve in space, usually represented as a polyline) describes facilities for moving through space or connections in space (roads, rivers, power lines, etc.). A *region* is the abstraction for an object whose extent is relevant (e.g. a forest or a lake). These terms refer to two-dimensional space, but the same abstractions are valid in three or higher-dimensional spaces.

Now, considering points, the usual word for positions or locations changing over time is *move*. Regions may change their location (i.e. *move*) as well as their shape (*grow* or *shrink*). Hence we conclude that spatio-temporal databases are essentially *databases about moving objects*.

Since lines (curves) are themselves abstractions or projections of movements, it appears that they are not the primary entities whose movements should be considered, and we should focus first<sup>2</sup> on *moving points* and *moving regions*. In the approach described in this paper we will consider the fundamental properties of moving points and moving (and evolving) regions and try to support their treatment in data modeling and querying, rather than be driven by particular (existing) applications. On the other hand, if we succeed in providing such basic support, then we may be able to initiate applications that so far have never been thought of. Table 1 shows a list of entities that can move, and questions one might ask about their movements.

Although we focus on the general case of geometries that may change in a continuous manner (i.e. move), one should note that there is a class of applications where geometries change only in discrete steps. Examples are boundaries of states, or cadastral applications, where e.g. changes of ownership of a piece of land can only happen through specific legal actions. Our proposed way of modeling is general and includes these cases, but for them also more traditional strategies could be used, and we shall compare the approaches in the paper.

<sup>&</sup>lt;sup>1</sup> This is in fact the goal of the EU-TMR-Project CHOROCHRONOS under which this work was done.

<sup>&</sup>lt;sup>2</sup> However, this does not mean that line features changing over time are entirely irrelevant; they should certainly be included into modeling in the long run. In fact, in the continuation of this work [GBE+98] we *did* include moving lines into the model, because they are also needed for reasons of closure under operations.

Also, if we consider transaction time (or bitemporal) databases, it is clear that changes to geometries happen only in discrete steps through updates to the database. Hence it is clear that the description of moving objects refers first of all to valid time. So we assume that complete descriptions of moving objects are put into the database by the applications, which means we are in the framework of historical databases reflecting the current knowledge about the past<sup>3</sup> of the real world. Transaction time databases about moving objects may be feasible, but will not be considered initially.

Moving Regions

Moving Points

Moving Points	Moving Regions
People:	Countries
• Movements of a terrorist/spy/criminal	What was the largest extent ever of the Roman
Animals	empire?
• Determine trajectories of birds, whales,	• On which occasions did any two states merge?
• Which distance do they traverse, at which speed?	(Reunification, etc).
How often do they stop?	Which states split into two or more parts?
• Where are the whales now?	How did the Serb-occupied areas in former Yugo-
• Did their habitats move in the last 20 years?	slavia develop over time? When was the maximal
Satellites, spacecraft, planets	extent reached? Was Ghorazde ever part of their
• Which satellites will get close to the route of this	territory?
spacecraft within the next 4 hours?	Forests, Lakes
Cars	<ul> <li>How fast is the Amazone rain forest shrinking?</li> </ul>
• Taxis: Which one is closest to a passenger request	• Is the dead sea shrinking? What is the minimal and
position?	maximal extent of river X during the year?
• Trucks: Which routes are used regularly?	Glaciers
• Did the trucks with dangerous goods come close to a	• Does the polar ice cap grow? Does it move?
high risk facility?	Where must glacier X have been at time Y (backward)
Planes	projection)?
<ul> <li>Were any two planes close to a collision?</li> </ul>	Storms
• Are two planes heading towards each other (going to	• Where is the tornado heading? When will it reach
crash)?	Florida?
• Did planes cross the air territory of state X?	High/low pressure areas
• At what speed does this plane move? What is its top	• Where do they go? Where will they be tomorrow?
speed?	Scalar functions over space, e.g. temperature
• Did Iraqi planes cross the 39th degree?	• Where has the 0-degree boundary been last midnight?
Ships	People
• Are any ships heading towards shallow areas?	Movements of the celts etc.
• Find "strange" movements of ships indicating illegal	Troops, armies
dumping of waste.	• Hannibal going over the alps. Show his trajectory.
Rockets, missiles, tanks, submarines	When did he pass village X? Cancer
All kinds of military analyses	
	• Can we find in a series of X-ray images a growing cancer? How fast does it grow? How big was it on
	June 1, 1995. Why was it not discovered then?
	Continents
	Continents

Table 1: Moving objects and related queries

• History of continental shift.

There is also an interesting class of applications that can be characterized as artifacts involving space and time, such as interactive multimedia documents, virtual reality scenarios, animations, etc. The techniques developed here might be useful to keep such documents in databases and ask queries related to the space and time occurring in these documents.

The purpose of this paper is to describe and discuss an approach to modeling moving and evolving spatial objects based on the use of *abstract data types*. Essentially, we introduce data types for moving points and moving regions together with a set of operations on such entities. One needs also a number of related auxiliary data types, such as pure spatial or temporal types, time-dependent real numbers,

<sup>&</sup>lt;sup>3</sup> For certain kinds of moving objects with predetermined schedules or trajectories (e.g. spacecraft, air planes, trains) the expected future can alse be recorded in the database.

and so forth. This collection of types and operations can then be integrated into any DBMS object algebra or query language to obtain a complete data model and query language.

The goal of this first paper on the approach is not yet to offer a specific design of such types and operations or a formal definition of their semantics. This needs to be done in further steps. Instead, here the goal is to give an outline of the work that should be done, to justify the approach in the light of possible alternatives, and to discuss a number of basic design choices that need to be made before delving into the specific designs.

There has been a large body of work on spatial and on temporal databases. We discuss the basic approaches taken in these fields within Section 3. Not so many papers have addressed the integration of space and time. We discuss this more specific research in Section 4.

The paper is structured as follows: Section 2 explains the basic idea of spatio-temporal data types in a bit more detail. Section 3 is devoted to discussing basic questions regarding the approach as well as some fundamental design choices that need to be made. Section 4 discusses related work, and Section 5 offers conclusions and future work.

## 2 The Basic Idea

Let us assume that a database consists of a set of *object classes* (of different *types* or *schemas*). Each object class has an associated set of *objects*; each object has a number of *attributes* with values drawn from certain *domains* or *atomic data types*. Of course, there may be additional features, such as object (or oid-) valued attributes, methods, object class hierarchies, etc. But the essential features are the ones mentioned above; these are common to all data models and already given in the relational model.

We now consider extensions to the basic model to capture time and space. As far as objects are concerned, an object may be created at some time and destroyed at some later time. So we can associate a validity interval with it. As a simplification, and to be able to work with standard data models, we can even omit this validity interval, and just rely on time-dependent attribute values described next.

## 2.1 Spatio-Temporal Types and Operations

Besides objects, attributes describing *geometries changing over time* are of particular interest. Hence we would like to define collections of *abstract data types*, or in fact *many-sorted algebras* containing several related types and their operations, for spatial values changing over time. Two basic types are *mpoint* and *mregion*. Let us assume that purely spatial data types called *point* and *region* are given that describe a point and a region in the 2D-plane<sup>4</sup> (a region may consist of several disjoint areas which may have holes) as well as a type *time* that describes the valid time dimension. Then we can view the types *mpoint* and *mregion* as mappings from time into space, that is

 $\frac{mpoint}{mregion} = \underbrace{time} \rightarrow \underbrace{point}$  $mregion = \underbrace{time} \rightarrow region$ 

We restrict attention to movements in 2D space, but the approach can, of course, be used as well to describe timedependent 3D space.

More generally, we can introduce a type constructor  $\tau$  which transforms any given atomic data type  $\alpha$  into a type  $\tau(\alpha)$  with semantics

$$\tau(\alpha) = time \rightarrow \alpha$$

and we can denote the types *mpoint* and *mregion* also as  $\tau(point)$  and  $\tau(region)$ , respectively.

A value of type  $\underline{mpoint}$  describing a position as a function of time can be represented as a curve in the three-dimensional space (x, y, t) shown in Figure 1. We assume that space as well as time dimensions are continuous, i.e., isomorphic to the real numbers. (It should be possible to insert a point in time between any two given times and ask for e.g. a position at that time.)

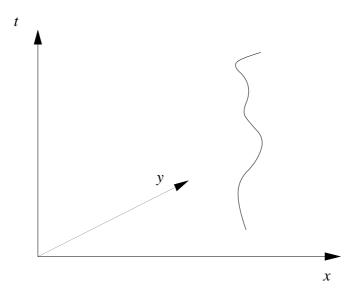


Figure 1: A moving point

A value of type  $\underline{mregion}$  is a set of volumes in the 3D space (x, y, t). Any intersection of that set of volumes with a plane  $t = t_0$  yields a  $\underline{region}$  value, describing the moving region at time  $t_0$ . Of course, it is possible that this intersection is empty, and an empty region is also a proper region value.

We now describe a few example operations for these data types. Note that these are purely for illustrative purposes; this is in no way intended to be a closed or complete design. Such a complete design is being developed in [GBE+98].

Generic operations for moving objects are, for example:

$\tau(\alpha) \times \underline{time}$	$\rightarrow \alpha$	at
$\tau(\alpha)$	$\rightarrow \alpha$	minvalue, maxvalue
$\tau(\alpha)$	$\rightarrow \underline{time}$	start, stop
$\tau(\alpha)$	$\rightarrow \underline{real}$	duration
α	$\rightarrow \tau(\alpha)$	const

At gives the value of a moving object at a particular point in time. Minvalue and maxvalue give the minimum and maximum values of a moving object. Both functions are only defined for types  $\alpha$  on which a total order exists. Start and stop return the minimum and maximum of a moving value's (time) domain, and duration gives the total length of time intervals a moving object is defined. We shall also use the functions startvalue(x) and stopvalue(x) as an abbreviation for at(x, start(x)) and at(x, stop(x)),

respectively. Whereas all these operations assume the existence of moving objects, const offers a canonical way to build spatio-temporal objects: const(x) is the "moving" object that yields x at any time.

In particular, for moving spatial objects we may have operations such as

*Mdistance* computes the distance between the two moving points at all times and hence returns a time changing real number, a type that we call  $\underline{mreal}$  ("moving real";  $\underline{mreal} = \tau(\underline{real})$ ), and  $\underline{visits}$  returns the positions of the moving point given as a first argument at the times when it was inside the moving region provided as a second argument. Here it becomes clear that a value of type  $\underline{mpoint}$  may also be a partial function, in the extreme case a function where the point is undefined at all times.

Operations may also involve pure spatial or pure temporal types and other auxiliary types. For the following examples, let <u>line</u> be a data type describing a curve in 2D space which may consist of several disjoint pieces; it may also be self-intersecting. Let <u>region</u> be a type for regions in the plane which may consist of several disjoint faces with holes. Let us also have operations

<u>mpoint</u>	$\rightarrow \underline{line}$	trajectory
mregion	$\rightarrow \underline{region}$	traversed
$\underline{point} \times \underline{region}$	$\rightarrow \underline{bool}$	inside
<u>line</u>	$\rightarrow \underline{real}$	length

Here *trajectory* is the projection of a moving point onto the plane. The corresponding projection for moving regions is the operation *traversed* that gives the total area the moving region ever has covered. *Inside* checks whether a point lies inside a region, and *length* returns the total length of a *line* value.

## 2.2 Some Example Queries

The presented data types can now be embedded into any DBMS data model as attribute data types, and the operations be used in queries. For example, we can integrate them into the relational model and have a relation

```
flights (id: string, from: string, to: string, route: mpoint)
```

We can then ask a query "Give me all flights from Düsseldorf that are longer than 5000 kms":

```
SELECT id
FROM flights
WHERE from = "DUS" AND length (trajectory (route)) > 5000
```

This query uses projection into space. Dually, we can also formulate queries projecting into time. For example, "Which destinations can be reached from San Francisco within 2 hours?":

<sup>&</sup>lt;sup>5</sup> Actually, const(x) does not move at all!

```
SELECT to
FROM flights
WHERE from = "SFO" AND duration (route) <= 2.0
```

Beyond projections into space and time, there are also genuine spatio-temporal questions that cannot be solved on projections. For example, "Find all pairs of planes that during their flight came closer to each other than 500 meters!":

```
SELECT A.id, B.id
FROM flights A, flights B
WHERE A.id > B.id AND minvalue (mdistance (A.route, B.route)) < 0.5
```

This is in fact an instance of a spatio-temporal join.

The information contained in spatio-temporal data types is very rich. In particular, relations that would be used in traditional or spatial databases can be readily derived. For instance, we can easily define views for flight schedules and airports:

```
CREATE VIEW schedule AS
SELECT id, from, to, start (route) AS departure, stop (route) AS arrival
FROM flights
CREATE VIEW airport AS
SELECT DISTINCT from AS code, startvalue (route) AS location
FROM flights
```

The above examples use only one spatio-temporal relation. Even more interesting examples arise if we consider relationships between two or more different kinds of moving objects. To demonstrate this we use a further relation consisting of weather information, such as high pressure areas, storms, or temperature maps.

```
weather (kind: string, area: mregion)
```

The attribute "kind" gives the type of weather event, such as, "snow-cloud" or "tornado", and the "area" attribute provides the evolving extents of the weather features.

We can now ask, for instance, "Which flights went through a snow storm?"

```
SELECT id
FROM flights, weather
WHERE kind = "snow storm" AND duration (visits (route, area)) > 0
```

Here the expression *visits*(route, area) computes for each flight/storm combination a moving point that gives the movement of the plane inside this particular storm. If a flight passed a storm, this moving point is not empty, that is, it exists for a certain amount of time, which is checked by comparing the *duration* with 0. Similarly, we can find out which airports were affected by snow storms:

```
SELECT DISTINCT from
FROM airport, weather
WHERE kind = "snow storm" AND location inside traversed (area)
```

Finally, we can extend the previous query to find out which airports are most affected by snow storms. We can intersect the locations of airports with all snow storms by means of *visits* and determine the total durations:

SELECT code, SUM(duration (visits (const (location), area))) AS storm\_hours
FROM airport, weather
WHERE kind = "snow storm"
GROUP BY code
HAVING storm\_hours > 0
ORDER BY storm\_hours

## 3 Some Fundamental Issues and Choices

Given this proposal of an approach to spatio-temporal modeling and querying, several basic questions arise that need to be clarified before proceeding in this direction:

- How is this related to the approaches taken in spatial databases and in temporal databases?
- Is it not sufficient to simply plug in spatial data types into temporal databases?
- We have seen spatio-temporal data types that are mappings from time into spatial data types. Is this realistic? How can we store them? Don't we need finite, discrete representations?
- If we use discrete representations, what do they mean? Are they observations of the moving objects?
- If we use discrete representations, how do we get the infinite entities from them that we really want to model? What kind of interpolation should be used?
- Finally, how does all this compare to the constraint database approach?

In the following subsections we discuss these questions.

#### 3.1 The Spatial vs. the Temporal Database Approach

The proposed approach is in fact quite similar to what has been done in spatial databases so far. There, a database is viewed as a collection of object classes; objects may or may not have attributes of spatial data types. Research has then tried to identify "good" designs of collections of types and operations, or algebras (e.g. [SV89, SH91, GS95]). As far as the DBMS is concerned, spatial data types are in principle not different from other data types. Of course, they need special support in indexing, join methods, etc., but this might also happen to other data types. So the proposal of spatio-temporal data types directly continues the spatial DB approach.

The obvious question is whether one could not equally well, or perhaps better, extend the approach taken in temporal databases.

The following is surely a simplification, but should in essence be true: in temporal databases the emphasis has been on considering databases as containing collections of *facts* rather than objects. Hence a tuple in a relation is basically a fact. A normal database contains facts that describe what is *now* believed in the database to be the *current* state of the real world. To obtain temporal databases, tuples are extended with *time stamps* that associate either a *valid time interval* (historical databases) or

a *transaction time interval* (rollback databases), or both (bitemporal databases) [SA85, Sn87]. A valid time interval expresses when this fact was true in the real world; a transaction time interval shows when the fact was believed in the database. Hence we get, for example, relations like the following:

```
employee (name: string | salary: int || from | to | begin | end)
```

It is important to note that time stamps are system-defined and maintained attributes rather than user-defined as in spatial databases. In a temporal database of some flavor (e.g. historical), *every* relation has these (e.g. valid time) attributes. This makes sense, since time is a universal concept that applies to all facts in a database. Because time is so general that it affects all facts of the database, it definitely makes sense to let the system deal with it as far as possible automatically. Hence the user does not have to specify time attributes when creating a new relation schema, and in querying, a lot of effort has been invested to make sure that these system-maintained attributes behave naturally. For example, performing a join on two tables, the system automatically puts only tuples together that are valid at the same time. Also, if the user is not interested in the time aspects and does not mention them in a query, the behavior should be consistent with that of a standard database (these issues are known as upward compatibility, snapshot reducibility, support of legacy applications, etc. [BJ96]).

Because a user does not declare and see explicit time attributes, there is no big incentive to offer e.g. time intervals with a number of operations in the style of abstract data types that would then be used like other data types in querying (although some work in this direction exists [Lo93]). Rather, special query language extensions are provided to allow the user to refer to and describe relationships between the implicit time attributes.

If we try to extend this approach in a straightforward way to integrate space, we could add a system-maintained spatial attribute (e.g. a region) to each tuple. But what would that mean? To be consistent with the fact-based interpretation, it should mean that this is the region in space where this fact is true. There may be a few applications with facts whose truth varies over space. But the vast majority of facts is independent of space. Hence on the whole, it does not seem the right approach to associate a system-defined spatial attribute with each tuple.

We have discussed only the perhaps most popular approach of using tuple time stamps. There is also work in temporal databases proposing attribute time stamps, that is, describe the development of an attribute value by giving a set of (*time-interval*, *value*) pairs, or a sequence of (*time*, *value*) pairs [CC87, GV85, Ga88]. In fact, at an abstract level these approaches view attribute values as functions from time into some domain, as we do here. Hence this is not so far from our proposal of spatiotemporal data types. Also the *time sequences* approach [SS87] appears much more closely related than tuple time stamps.

# 3.2 Why Not Just Use "Temporal Databases With Spatial Data Types"

Here the idea is quite simple: take any temporal data model or DBMS with its system-maintained time attribute(s), and enhance it by offering spatial data types with operations to be used as user-defined attributes, as in spatial databases. For example, we may have a valid-time relation:

country (name: *string* | area: *region* || from | to)

Each tuple describes the extent of a country during a certain period of time. Whenever a country's boundaries change, this is recorded in another tuple.

This is something like the cross product of temporal and spatial databases. Capabilities of spatial and temporal systems are combined without any specific integration effort. This approach is natural and reasonable, and it appears that its technology is already well-understood, as techniques from the two fields can be used. However, it is limited to certain classes of spatio-temporal applications and also has some other drawbacks, as we will see. As far as data modeling is concerned, this kind of model can essentially describe stepwise constant values. To understand its scope, let us first introduce a classification of spatio-temporal applications.

# 3.2.1 Classes of Applications

We characterize applications with respect to their "shape" in the three-dimensional space (2D space, time). For example, (point, point) means a point in space and a point in time.

- (1) Events in space and time (point, point). Examples are archeological discoveries, plane crashes, volcano eruptions, earthquakes (at a large scale where the duration is not relevant).
- (2) Locations valid for a certain period of time (point, interval). Examples are: cities built at some time, still existing or destroyed; construction sites (e.g. of buildings, highways); branches, offices, plants, or stores of a company; coal mines, oil wells, being used for some time; or "immovables", anything that is built at some place and later destroyed.
- (3) Set of location events sequence of (point, point). Entities of class (1) when viewed collectively. For example, the volcano eruptions of the last year.
- (4) Stepwise constant locations sequence of (point, interval). Examples are: the capital of a country; the headquarter of a company; the accommodations of a traveler during a trip; the trip of an email message (assuming transfer times between nodes are zero).
- (5) Moving entities moving point. Examples are people, planes, cars, etc., see Table 1.
- (6) Region events in space and time (region, point). E.g., a forest fire at large scale.
- (7) Regions valid for some period of time (region, interval). For example, the area closed for a certain time after a traffic accident.
- (8) Set of region events sequence of (region, point). For example, the Olympic games viewed collectively, at a large scale.
- (9) Stepwise constant regions sequence of (region, interval). For example, countries, real estate (changes of shape only through legal acts), agricultural land use, etc.
- (10) *Moving entities with extent moving region*. For example, forests (growth); forest fires at small scale (i.e. we describe the development); people in history; see Table 1.

# 3.2.2 Suitability of this Approach

As far as describing the structure of data is concerned, the approach of using "temporal databases with spatial data types" (SDT-TDB for short) can naturally describe application classes (1) through (4) and (6) through (9). But it cannot capture any kind of movement, that is, classes (5) and (10). On the other hand, our proposal of spatio-temporal data types is entirely general and can easily describe all ten classes of applications.

If we consider operations on data, then SDT-TDBs have difficulty to support queries that refer to the development of an entity over time, for example, "What was the largest extent of a country ever?" or "Find travelers that move frequently!". Such questions have to be translated into operations on sets of tuples, and the first step is always to retrieve all tuples describing the entity. Apart from being inefficient, defining operations on sets of tuples and integrating these into a query language as well as into query processing is difficult. Viewing the time-dependent geometry as an entity and an ADT as we propose seems much cleaner and simpler.

There is also a problem if the object with the stepwise constant spatial attribute changes frequently with respect to other attribute values. In that case, a fresh version of the tuple needs to be created whenever the other attribute value changes. Traditional temporal database research has assumed that attribute values have small representations. This is not true for spatial entities, which may have quite large descriptions. Hence if we keep many copies of the spatial attribute, just because another attribute changes, then a lot of storage is wasted. One can try to avoid this by vertical decomposition of such relations, but this, of course, has also its drawbacks, as joins are needed to put tuples together again.

In summary, this approach is valid and can support some applications, but also has its problems. Spatio-temporal data types support in addition all kinds of movements, and avoid the mentioned problems. So they seem preferable even for those applications that can be treated with SDT-TDBs.

# 3.3 Abstract vs. Discrete Modeling

What does it mean to develop a data model with spatio-temporal data types? Actually, this is a design of a *many-sorted algebra*. There are two steps:

- 1. Invent a number of types and operations between them that appear to be suitable for querying. So far these are just names, which means one gives a *signature*. Formally, the signature consists of *sorts* (names for the types) and *operators* (names for the operations).
- 2. Define semantics for this signature, that is, associate an algebra, by defining *carrier sets* for the sorts and *functions* for the operators. So the carrier set for a type *t* contains the possible values for *t*, and the functions are mappings between the carrier sets.

For a formal definition of many-sorted signature and algebra see [EM85] or [Gü93]. Now it is important to understand that one can make such designs at two different levels of abstraction, namely as *abstract* or as *discrete models*.

#### 3.3.1 Abstract Models Are Simple ...

Abstract models allow us to make definitions in terms of infinite sets, without worrying whether finite representations of these sets exist. This allows us to view a moving point as a continuous curve in the 3D space, as an *arbitrary* mapping from an infinite time domain into an also infinite space domain. All the types that we get by application of the type constructor  $\tau$  are functions over an infinite domain, hence each value is an infinite set.

This abstract view is the conceptual model that we are interested in. The curve described by a plane flying over space is continuous; for any point in time there exists a value, regardless of whether we are

able to give a finite description for this mapping (or relation). In Section 2 we have in fact described the types mentioned under this view. In an abstract model, we have no problem in using types like "moving real", *mreal*, and operations like

$$mpoint \times mpoint \longrightarrow mreal$$
 mdistance

since it is quite clear that at any time some distance between the moving points exists (when both are defined). It is also easy to introduce an operation *velocity*:

$$\underline{mpoint} \longrightarrow \underline{mpoint}$$
 velocity

This is just the derivative of the time-dependent vector r(t) giving the position of the moving point, that is,  $\frac{\partial}{\partial t} \vec{Y}(t)$ , usually denoted as r(t), which is a time-dependent vector again and hence matches the type  $\underline{mpoint}$ .

Defining formally an algebra for an abstract model looks as follows. As mentioned above, we need to define carrier sets for the types (sorts) and functions for the operators. For a type t, we denote its carrier set as  $A_t$  and for an operator op the function giving its semantics as  $f_{op}$ . We consider the following example signature:

sorts point, time, real, mpoint, mrealoperators
$$\underline{mpoint} \times \underline{time}$$
 $\rightarrow \underline{point}$ attime $\underline{mpoint} \times \underline{mpoint}$  $\rightarrow \underline{mreal}$ mdistance

Here *attime* is the operation that gives us the position of the moving point at the specified time. We first define the carrier sets:

```
A_{\underline{point}} := \mathbb{R}^2 \cup \{\bot\}
A_{\underline{time}} := \mathbb{R} \cup \{\bot\}
A_{\underline{real}} := \mathbb{R} \cup \{\bot\}
A_{\underline{mpoint}} := \{f \mid f: A_{\underline{time}} \to A_{\underline{point}} \text{ is a function}\}
A_{\underline{mreal}} := \{f \mid f: A_{\underline{time}} \to A_{\underline{real}} \text{ is a function}\}
```

So a point is an element of the plane over real numbers, or undefined.<sup>6</sup> For the "moving" types one could also provide a single generic definition based on the type constructor  $\tau$  introduced in Section 2:

$$\forall \alpha \in \{\underline{point}, \underline{real}, ...\}: A_{\tau(\alpha)} := \{f \mid f: A_{\underline{time}} \rightarrow A_{\alpha} \text{ is a function}\}$$

Functions are defined as follows. Let r, s be values of type mpoint and t a time.

$$f_{attime}(r, t) := r(t)$$

We include the value ⊥ (undefined) into all domains to make the functions associated with operators complete. This is more practical than have the system return an error when evaluating a partial function.

$$f_{mdistance}(r, s) :=$$
 $g: A_{\underline{time}} \to A_{\underline{real}} \text{ such that } g(t) = \begin{cases} d(r(t), s(t)) & \text{if } r(t) \neq \bot \land s(t) \neq \bot \\ \bot & \text{otherwise} \end{cases}$ 

where d(p, q) denotes the Euclidean distance between two points in the plane.

So abstract models are conceptually simple and their semantics can be defined relatively easily. Again, this simplicity is due to the fact that we admit definitions in terms of infinite sets and functions without worrying whether finite representations exist.

# 3.3.2 ... But Only Discrete Models Can Be Implemented

The only trouble with abstract models is that we cannot store and manipulate them in computers. Only finite and in fact reasonably small sets can be stored; data structures and algorithms have to work with *discrete* (*finite*) *representations* of the infinite point sets. From this point of view, abstract models are entirely unrealistic; only discrete models are usable.

This means we somehow need discrete models for moving points and moving regions as well as for all other involved types (<u>mreal</u>, <u>region</u>, ...). We can view discrete models as <u>approximations</u>, finite descriptions of the infinite shapes we are interested in. In spatial databases there is the same problem of giving discrete representations for in principle continuous shapes; there almost always <u>linear approximations</u> have been used. Hence, a region is described in terms of polygons and a curve in space (e.g. a river) by a polyline. Linear approximations are attractive because they are easy to handle mathematically; most algorithms in computational geometry work on linear shapes such as rectangles, polyhedra, etc. A linear approximation for a moving point is a polyline in 3D space; a linear approximation for a moving region is a set of polyhedra (see Figure 2). Remember that a moving point can be a partial function, hence it may disappear at times, the same is true for the moving region.

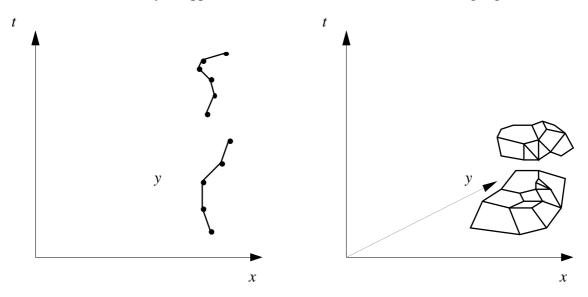


Figure 2: Discrete representations for moving points and moving regions

Defining formally an algebra for a discrete model means the same as for the continuous model: Define carrier sets for the sorts and functions for the operators. We consider a part of the example above:

**sorts**  $\underline{point}$ ,  $\underline{time}$ ,  $\underline{real}$ ,  $\underline{mpoint}$  **operators**  $\underline{mpoint} \times time \longrightarrow point$  **attime** 

Type <u>mreal</u> and operator *mdistance* have been omitted; for good reason, as we will see. Carrier sets can be defined as follows:

$$\begin{split} A_{\underline{point}} &:= D_{\underline{point}} \cup \{\bot\} \qquad \text{where } D_{\underline{point}} = \text{real} \times \text{real} \\ A_{\underline{time}} &:= D_{\underline{time}} \cup \{\bot\} \qquad \text{where } D_{\underline{time}} = \text{real} \\ A_{\underline{real}} &:= \text{real} \cup \{\bot\} \\ A_{\underline{mpoint}} &:= \{ <\!(p_1, t_1, b_1, c_1), \ldots, (p_m, t_m, b_m, c_m) \!\!>\! \mid m \! \geq 0, \\ & (\forall 1 \! \leq \! i \! \leq \! m \! : p_i \! \in D_{\underline{point}}, t_i \! \in D_{\underline{time}}, b_i \! \in \text{bool}, c_i \! \in \text{bool}), \\ & (\forall i, j \in \{1, \ldots, m\} \colon i < j \implies t_i < t_i) \, \} \end{split}$$

A few explanations are needed. Here by "real" and "bool" we mean data types offered by a programming language. We have introduced names for the defined part of a carrier set, e.g.  $D_{point}$ . A moving point is represented by a sequence of quadruples. The sequence may be empty; this will mean that the position is undefined at all times. Each quadruple contains a position in space  $p_i$  and a time  $t_i$ . It also contains a flag  $b_i$  which tells whether the point is defined at times between  $t_i$  and  $t_{i+1}$  ( $b_i$  = true). This allows for the representation of partial functions (of the conceptual level). Finally, there is a flag  $c_i$  which states whether between  $t_i$  and  $t_{i+1}$  a stepwise constant interpretation is to be assumed, i.e., the point stayed in  $p_i$ , did not move ( $c_i$  = true), or linear interpolation, i.e., a straight line between  $p_i$  and  $p_{i+1}$ , is to be used ( $c_i$  = false). This representation has been chosen in order to support all classes of applications for moving points (1) through (5) of Section 3.2.1, e.g. unique events, stepwise constant locations, etc.

The intended meaning of the structure that we have just described needs of course to be formalized. This is exactly the semantics of the operator *attime*:

Let r be a value of type  $\underline{mpoint}$  and t a  $\underline{time}$  value. Let  $r = \langle (p_1, t_1, b_1, c_1), \ldots, (p_m, t_m, b_m, c_m) \rangle$  for some  $m \ge 0$ .

$$f_{attime} (r, t) := \begin{cases} \bot & \text{if } m = 0 \\ \bot & \text{if } m > 0 \land (t < t_1 \lor t > t_m) \\ p_i & \text{if } m \ge 1 \land (\exists i \in \{1, ..., m\} \colon \ t_i = t) \\ lin(p_i, \ t_i, \ p_{i+1}, \ t_{i+1}, \ t) & \text{if } m \ge 2 \land (\exists i \in \{1, ..., m-1\} \colon \ (t_i < t < t_{i+1}) \\ & \land b_i = true \land c_i = false \ ) \end{cases}$$

$$p_i & \text{if } m \ge 2 \land (\exists i \in \{1, ..., m-1\} \colon \ (t_i < t < t_{i+1}) \\ & \land b_i = true \land c_i = true \ )$$

$$\bot & \text{if } m \ge 2 \land (\exists i \in \{1, ..., m-1\} \colon \ (t_i < t < t_{i+1}) \\ & \land b_i = false \ ) \end{cases}$$

where  $lin(p_1, t_1, p_2, t_2, t)$  is a function that performs linear interpolation (puts a line through the two points  $(p_1, t_1)$  and  $(p_2, t_2)$  in 3D space and returns the point p on the line at time t).

One can observe that definitions for the discrete model are considerably more complex than those for the abstract model. On the other hand, they can be translated into data structures and algorithms which is not the case for the abstract model.

Apart from complexity, there are other difficulties with discrete modeling. Suppose we wish to define the type <u>mreal</u> and the operation <u>mdistance</u>. What is a discrete representation of the type <u>mreal</u>? Since we like linear approximations for the reasons mentioned above, the obvious answer would be to use a sequence of pairs (*value*, *time*) and use linear interpolation between the given values, similarly as for the moving point. Then an <u>mreal</u> value would look as shown in Figure 3. (For one-dimensional values depending on time it is more natural to use a horizontal time axis.)




Figure 3: Discrete model of a moving real

If we now try to define the *mdistance* operator

$$\underline{mpoint} \times \underline{mpoint} \longrightarrow \underline{mreal}$$
 mdistance

we have to determine the time-dependent distance between two moving points represented as polylines. To see what that means, imagine that through each vertex of each of the two polylines we put a plane  $t = t_i$  parallel to the xy-plane. In three dimensions this is hard to draw; so we show it just in the x and t dimensions in Figure 4a. Within each plane  $t = t_i$  we can easily compute the distance; this will result in one of the vertices for the resulting  $\underline{mreal}$  value. Between two adjacent planes we have to consider the distance between two line segments in 3D space (see Figure 4b). However, this is not a linear but a quadratic function (moving along the time axis, the distance may decrease and then increase again).

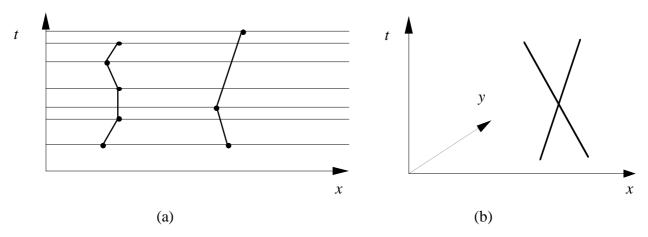


Figure 4: (a) Laying planes through vertices of a moving point; (b) two segments passing in 3D

This is annoying, especially since the minimal distance between two moving points can be much smaller than the distance measured in any of the planes  $t = t_i$ . Hence using just these measurements as vertices for the moving real and then use linear interpolation would lead to quite wrong results. What can be done? One can either stick with linear interpolation and then add as vertices the focal points of the parabolas describing the time-dependent distance between two planes. In this way at least the minimal distance would not be missed. However, then the discrete model would already be inconsistent in itself, as the behavior of the distance between the two polylines is not correctly represented. An alternative would be to define the discrete model for the moving real in such a way, that it contains parameters for quadratic functions between two vertices. But this immediately raises other questions. Why just quadratic functions motivated by the *mdistance* operation, perhaps other operations need other functions? Should we allow parameters for polynomials? Up to what degree? Storing these parameters is expensive. And all kinds of operations that we need on moving reals must then be able to deal with these functions.

We have discussed this example in some detail to make clear what kind of nasty problems arise in discrete modeling that we simply do not see in abstract modeling. This is certainly not the only example, we will discuss a similar problem below. Nevertheless, only discrete models are (directly) implementable.

# 3.3.3 Both Levels of Modeling Are Needed

We conclude that both levels of modeling are indispensable. For the discrete model this is clear anyway, as only discrete models can be implemented. However, if we restrict attention directly to discrete models, there is a danger that a conceptually simple, elegant design of query operations is missed. This is because the representational problems might lead us to prematurely discard some options for modeling.

For example, from the discussion above one might conclude that moving reals are a problem and no such type should be introduced. But then, instead of operations *minvalue*, *maxvalue*, etc. on moving reals one has to introduce corresponding operations for each time-dependent numeric property of a moving object. Suppose we are interested in *distance* between two moving points, *speed* of a moving point, and *size* and *perimeter* of a moving region. Then we need operators *mindistance*, *maxdistance*, *minspeed*, *maxspeed*, and so forth. Clearly, this leads to a proliferation of operators and to a bad design of a query language. So the better strategy is to start with a design at the abstract level, and then to aim for that target when designing discrete models.

# 3.4 Discrete Models: Observations vs. Description of Shape

Looking at the sequence of 3D points describing a moving point in a discrete model, one may believe that these are *observations* of the moving object at a certain position at a specific time. This may or may not be the case. Our view is that it is, first of all, an adequate description of the shape of a continuous curve (i.e., an approximation of that curve). We assume that the application has complete knowledge about the curve, and puts into the database a discrete description of that curve.

What is the difference to observations? Observations could mean that there are far too many points in the representation, for example, because a linear movement over an hour happens to have been observed every second. Observations could also be too few so that arbitrarily complex movements have happened between two recorded points; in that case our (linear or other) interpolation between these points could be arbitrarily wrong. Hence we assume that the application, even if it does make observations, employs some preprocessing of observations and also makes sure that enough observations are taken. Note that it is quite possible that the application adds points other than observations to a curve description, as it may know some physical laws governing the movements of this particular class of objects.

The difference in view becomes even more striking if we consider moving regions. We require the application to have complete knowledge about the 3D shape of a moving region so that it can enter into the database the polyhedron (or set of polyhedra) as a good approximation. In contrast, observations could only be a sequence of region values. But whereas for moving points it is always possible to make a straight line interpolation between two adjacent positions, there is no way that a database system could, in general, deduce the shape of a region between two arbitrary successive observations. For example, two observations may look as shown in Figure 5. This region has split and one of the resulting parts has developed a hole.

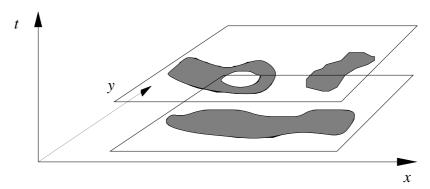


Figure 5: Two observations of a moving region

Hence, it is the job of the application to make enough observations and otherwise have some knowledge how regions of this kind can behave and then apply some preprocessing in order to produce a reasonable polyhedral description. How to get polyhedra from a sequence of observations, and what rules must hold to guarantee that the sequence of observations is "good enough" may be a research issue in its own right. We assume this is solved when data are put into the database.

# 3.5 Discrete Models: Linear vs. Nonlinear Functions for Shape Description

In a discrete model one can describe the shape of a continuous curve (e.g. a moving point) by either linear functions (a polyline) or other functions. In Section 3.3.2 we have explained why linear functions are attractive, and we have used linear interpolation in the example model. However, it is also possible to use, for example, higher order polynomials, and this has also certain advantages.

Technically, the model of Section 3.3.2 describes a moving point by a sequence of 3D points, and uses linear interpolation between two adjacent points. But this is entirely equivalent to a model which decomposes the time axis into a sequence of time intervals, and describes the curve within each time

interval by giving (the parameters of) a linear function. That is, one interval could be described as ([t', t''], a, b, c, d), meaning that the curve within the interval [t', t''] is r(t) = (x(t), y(t)) ith x(t) = at + b, y(t) = ct + d. Similarly, one could use in the model (and later store in a data structure) parameters of other functions.

Whereas in any case we are using a piece-wise approximation of the curve to be described, an advantage of higher-order polynomials could be that less pieces are needed, and that perhaps the approximation of the curve within each piece (time interval) could be more precise. Also, linear approximations are a bit unnatural for describing movements. Firstly, movements in most cases do not have sudden bends. Second, if we compute the derivative of linear functions for operations like *speed* (returning an *mreal*) or *velocity* (returning an *mpoint*), then we get stepwise constant results. If we take the derivative of such a result again (acceleration), it is either 0 (within time intervals) or infinite (at interval boundaries). All of this is quite unnatural.

An interesting option might be to allow piece-wise description by (up to) cubic polynomials. They have enough parameters (four) so that one can select independently two slopes and two positions at interval boundaries (see Figure 6). This allows one to describe bends in such a way that the first derivative (*speed*, *velocity*) is continuous.

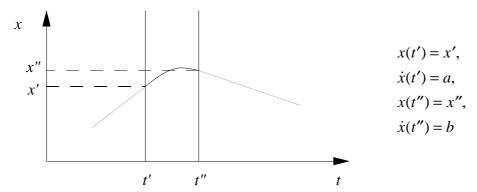


Figure 6: Fitting a curve at the boundaries of a time interval

Remember that it is the application's task to produce a good description of the curve, hence we assume here that the application would determine the time intervals as well as the parameters within each time interval and then put this into the database.

Whereas such a model would offer a more natural description of movement and speed, it is not clear into which difficulties it might lead in terms of definition of functions for other operations and of algorithms. Note that the curve so described is the "semantics" of the moving point, and all operations have to be formulated in terms of the positions on that curve. For example, we have to compute the *mdistance* between two moving points on the curves, or compute the part of the curve inside a polyhedron for the *visits* operation of Section 2. As mentioned before, most algorithms in computational geometry deal with linear shapes.

## 3.6 Relationship with the Constraint Database Approach

Following the seminal paper by Kanellakis, Kuper, and Revesz [KKR90, KKR95], the constraint database approach has gained a lot of interest, especially as a theoretically well-founded basis for spatial modelling and querying. The basic idea is that a spatial object is a, usually infinite, point set in a kdimensional space, in other words, a possibly infinite k-ary relation. One would like to describe manipulation of spatial objects (e.g., predicates, operations of spatial data types) as queries on these infinite relations described in one of the well-studied formalisms for querying relational databases such as relational algebra or calculus. Of course, directly manipulating infinite relations is impossible (quite similar to our discussion in Section 3.3); hence finite representations are needed. The idea is to describe the points/tuples belonging to an infinite relation by a formula of some logical theory. Hence a spatial object is represented as a set

$$\{(x_1, ..., x_k) \mid \varphi(x_1, ..., x_k)\}$$

where  $x_1, ..., x_k$  are real variables occurring free in formula  $\varphi$ . Formula  $\varphi$  is in general a disjunction of conjunctions of constraints. Such a conjunction of constraints is called a *generalized tuple*,  $\varphi$  as a whole a *generalized relation*. For example, a generalized tuple may have the form  $x + 2y \le 3 \land x > 8$  which can be viewed as a generalization of a "classical" tuple name = "Smith"  $\land age = 32$ , describing a single point. Various classes of constraints with different expressive power have been studied, for example, polynomial constraints [KKR95, PVV94] or linear (polynomial) constraints (e.g. [VGV95, GRSS97, BBC97]). Note that with linear constraints, each constraint represents a hyperplane (=) or halfspace (<,  $\le$ , >,  $\ge$ ); a conjunction of constraints can represent a point, part of a hyperplane, or a convex polytope. Hence a generalized relation can represent basically any linear shape, e.g. a union of convex polytopes.

For querying, for example a *symbolic relational algebra* can be defined [GRSS97] which expresses the classical operations to be applied to the "semantic" infinite relations in terms of corresponding constraint manipulations. For example,  $\sigma_F(R)$  where F is a conjunction of constraints, is applied to a generalized relation R by conjuncting F to each tuple in R.

How does this compare to the ADT approach used in spatial databases and also proposed in this paper for ST data bases? With the ADT approach, one tries to identify some basic abstractions (e.g. point, region) and to capture them in data types. One considers operations that appear to be basic, and tries to maintain closure properties (e.g. union, intersection and difference of the underlying point sets). Topological, direction, or distance relationships are introduced as far as they seem relevant. Semantics of types and operations are defined using some "unrestricted" mathematical notation. Data structures and algorithms for the operations are selected independently; they are not automatically derived from the semantics definition. In a system, mentioning an operation in a query leads rather directly to the selection of a corresponding algorithm for the query plan.

In contrast, constraint databases offer essentially a single type *geometry* represented as a generalized relation; this type can represent arbitrary shapes in *k* dimensions. The way operations are determined in designs of spatial algebras are criticized as being ad-hoc; here relational calculus or algebra are viewed as more appropriate theoretically well-founded formalisms. In designing a spatial algebra one can identify an operation of interest, and then describe its semantics with essentially "unlimited expressive power" (since arbitrary mathematics can be used); on the other hand, the user of such a design is restricted to the operations offered in formulating queries. In contrast, in constraint databases manipulations are restricted to what the given formalism offers (e.g. linear calculus or algebra in [VGV95]). For example, one cannot express distance computations or connectivity predicates [GRS98]. But then, one has a clear picture of the expressive power of this language.

Another aspect is that users would like to formulate queries in terms of simple, natural concepts and relationships such as *inside* or *adjacent* rather than encode these concepts in operations of the constraint language.

Recently the trend in constraint database research has been to acknowledge that certain operations are needed that cannot be expressed in the given formalism, and to add these as *external functions* [BBC97] or *primitives* [GRS98], and also to add *macro* operations, which are operations of interest at the user level which are expressible, but complex, in the formalism.

In conclusion, it seems that the two approaches can very well augment each other. Constraint databases have advantages in their dimension-independence and more systematic expressive power. The ADT approach offers a clear picture of what operations are needed at the user level, can offer any kind of operation perceived as needed, and can link these directly to efficient algorithms.

## 4 Related Work

For several years researchers both in the spatial and in the temporal community have recognized the need of a simultaneous treatment and integration of data with spatial and temporal features in databases. A comprehensive bibliography on spatio-temporal databases until 1994 is given in [ASS94]. Many of its articles document the interaction of space and time through application examples. But nevertheless, up to now research on models for spatio-temporal databases is still in its infancy.

Most of the research on this topic has focused on the extension of specialized spatial or temporal models to incorporate the other dimension. Most modeling approaches adopt the snapshot view, i.e., represent space-time data as a series of snapshots. Gadia et al. [GCT93] propose time- and space-stamping of thematic attributes as a method to capture their time- and space-varying values. The time dimension describes when an attribute value is valid, and the spatial dimension expresses where it is valid. While each value has always a temporal evolution, it is doubtful whether it always has a spatial aspect, as discussed in Section 3.1. Worboys [Wo94] defines spatio-temporal objects as so-called spatio-bitemporal complexes. Their spatial features are given by simplicial complexes; their temporal features are described by bitemporal elements attached to all components of simplicial complexes. In [CT95] and [PD95] event-based approaches for ST databases are proposed. Events indicate changes of the locations and shapes of spatial objects and trigger the creation of new versions in the database. All these approaches are only capable of modeling discrete or stepwise constant but not continuous temporal evolutions of spatial data.

Yeh and Cambray [YC93, YC95] emphasize some aspects also mentioned in our paper. Since spatial data over time can be highly variable, they consider a continuous view of these data as indispensable and a snapshot view as inappropriate. So-called behavioral time sequences are introduced. Each element of such a sequence contains a geometric value, a date, and a behavioral function, the latter describing the evolution up to the next element of the sequence. Examples of such user or predefined functions are punctual functions, step functions, linear functions, and interpolation functions. A 2D object evolving in the course of time is described by a 3D object. Boundary representation is used to represent a solid as a union of faces. While there are some similar ideas, they have no notion of abstract spatio-temporal data types with operations.

An interesting proposal that directly addresses moving objects is given in [SWC+97]. Here a moving object, e.g. a car or plane, is described by a so-called *dynamic attribute*. A dynamic attribute contains a *motion vector* and can describe the current status of a moving object (e.g. heading in a certain direction at a certain speed). An update to the database can change this motion vector (e.g. when a plane takes a turn). In this model a query will return different results when posed at different times; queries about the expected future are also possible. This model is geared towards vehicle tracking applications; in contrast to our proposal attributes do not contain the whole history of a moving object.

Work in constraint databases generally applies to spatio-temporal settings as arbitrary shapes in multidimensional spaces can be described. Two papers that explicitly deal with spatio-temporal examples and models are [GRS98, CR97].

Several papers in the GIS literature study storage schemes for stepwise changing region values [Kä94, Pr89, RYG94, BM78]. The general idea is to use a start version and then record the changes.

Some work addresses spatio-temporal modeling within multimedia documents. In [VTS97] the assumption is that objects are rectangles that appear for some time related spatially and/or temporally with other objects. The temporal relationships are represented by a set of operators that apart from the relationship maintain its causality. This model does not cover motion and does not address arbitrary or changing object shapes. In [NNS97] a model for moving objects in a multimedia scene is proposed. Objects are represented in terms of their trajectory, as discrete snapshots. A set of objects comprises a scene represented as a graph. Edges between object nodes are labeled by spatio-temporal relationships. This model focuses on considering whole scenes and also the evolvement of relationships between objects. It also does not address changes in the shape of objects.

Computational geometry has also shown interest in time-varying spatial objects. For instance, [AR92, FL91, GMR91] deal with Voronoi diagrams of moving points. The task is to maintain the Voronoi diagram when a set of points is moving continuously over time.

## 5 Conclusions and Future Work

We have proposed a new approach to the modeling and implementation of spatio-temporal database systems based on spatio-temporal data types. This approach allows an entirely general treatment of time-changing geometries, whether they change in discrete steps, or continuously. Hence in contrast to most other work it also supports the modeling and querying of moving objects. Spatio-temporal data types can be used to extend any DBMS data model, and they offer a clear implementation strategy as extension packages to extensible DBMSs.

We feel that the paper opens up a new direction of research. As a first step, it is of crucial importance to clarify the underlying assumptions and to understand the available design options. Besides proposing the approach as such, this is the main contribution of this paper.

The next steps in this approach are the design of an abstract model, then a discrete model based on it, investigation of efficient data structures and algorithms for the discrete model, and implementation. We recently completed the systematic design and formal definition of a system of data types and operations at the abstract level [GBE+98]. We plan to define a part of this design as a discrete model.

Our own choice is to use linear descriptions for the <u>mpoint</u> and <u>mregion</u> types as well as for the spatial types (<u>line</u>, <u>region</u>) but to use (square roots of) quadratic functions for the representation of moving reals. In this way we can use the standard computational geometry algorithms for linear shapes, but have representations of time-dependent distances as well as perimeters and sizes of regions, that are consistent with the linear shapes on which they are based. As far as the design of data structures and algorithms and implementation are concerned, similar work has been done earlier for spatial databases in the ROSE algebra [GS95, GRS95].

## Acknowledgments

We are grateful to our partners in the CHOROCHRONOS project for asking many of the questions addressed in this paper. Thanks for many clarifying discussions especially to Mike Böhlen, Christian Jensen, Nikos Lorentzos, and Timos Sellis.

#### References

- [AR92] Albers, G., and T. Roos, Voronoi Diagrams of Moving Points in Higher Dimensional Spaces. *3rd Scandinavian Workshop on Algorithm Theory* (*SWAT'92*), LNCS 621, pp. 399-409, 1992.
- [ASS94] Al-Taha, K., R.T. Snodgrass, and M.D. Soo, Bibliography on Spatio-Temporal Databases. *ACM SIGMOD Record*, vol. 22, pp. 59-67, 1994.
- [BBC97] Belussi, A., E. Bertino, and B. Catania, Manipulating Spatial Data in Constraint Databases. Proc. of the 5th Intl. Symposium on Large Spatial Databases (Berlin, 1997), 115-141.
- [BJ96] Böhlen, M.H., and C. Jensen, Seamless Integration of Time into SQL. Dept. of Computer Science, Aalborg University, Technical Report R-96-49, Dec. 1996.
- [BM78] Basoglu, U., and J. Morrison, The Efficient Hierarchical Data Structure for the U.S. Historical Boundary File. *Harward Papers on GIS*, vol. 4, Addison-Wesley, 1978.
- [CC87] Clifford, J., and A. Croker, The Historical Relational Data Model (HRDM) and Algebra Based on Lifespans. Proc. 3rd Intl. Conf. on Data Engineering (Los Angeles, CA, 1987), 528-537.
- [CR97] Chomicki, J., and P.Z. Revesz, Constraint-Based Interoperability of Spatiotemporal Databases. Proc. of the 5th Intl. Symposium on Large Spatial Databases (Berlin, 1997), 142-161.
- [CT95] Claramunt, C., and M. Thériault, Managing Time in GIS: An Event-Oriented Approach. *Recent Advances in Temporal Databases*, Springer-Verlag, pp. 23-42, 1995.
- [EM85] Ehrig, H., and B. Mahr, Fundamentals of Algebraic Specification I. Springer, Berlin, 1985.
- [FL91] Fu, J.-J., and R.C.T. Lee, Voronoi Diagrams of Moving Points in the Plane. *Int. Journal of Computational Geometry and Applications*, vol. 1, no. 1, pp. 23-32, 1991.
- [Ga88] Gadia, S.K., A Homogeneous Relational Model and Query Languages for Temporal Databases. *ACM Transactions on Database Systems* 13 (1988), 418-448.
- [Gü93] Güting, R.H., Second-Order Signature: A Tool for Specifying Data Models, Query Processing, and Optimization. Proc. ACM SIGMOD Conf. (Washington, 1993), 277-286.
- [Gü94] Güting, R.H., An Introduction to Spatial Database Systems. VLDB Journal 4 (1994), 357-399.
- [GBE+98] Güting, R.H., M.H. Böhlen, M. Erwig, C.S. Jensen, N. Lorentzos, M. Schneider, and M. Vazirgiannis, A Foundation for Representing and Querying Moving Objects. FernUniversität Hagen, Informatik-Report 238, 1998
- [GCT93] Gadia, S.K., V. Chopra, and U.S. Tim, An SQL-Like Seamless Query of Spatio-Temporal Data. *Int. Workshop on an Infrastructure for Temporal Databases*, pp. Q-1 Q-20, 1993.
- [GMR91] Guibas, L., J.S.B. Mitchell and T. Roos, Voronoi Diagrams of Moving Points in the Plane. 17th Workshop on Graph-Theoretic Concepts in Computer Science, LNCS 570, pp. 113-125, 1991.
- [GRS95] Güting, R.H., Th. de Ridder, and M. Schneider, Implementation of the ROSE Algebra: Efficient Algorithms for Realm-Based Spatial Data Types. Proc. of the 4th Intl. Symposium on Large Spatial Databases (Portland, August 1995), 216-239.
- [GRS98] Grumbach, S., P. Rigaux, and L. Segoufin, The DEDALE System for Complex Spatial Queries. Proc. ACM SIGMOD Conf. (Seattle, 1998), 213-224.

- [GRSS97] Grumbach, S., P. Rigaux, M. Scholl, and L. Segoufin, DEDALE, A Spatial Constraint Database. Proc. Intl. Workshop on Database Programming Languages, 1997.
- [GS95] Güting, R.H., and M. Schneider, Realm-Based Spatial Data Types: The ROSE Algebra. *VLDB Journal 4* (1995), 100-143.
- [GV85] Gadia, S.K., and J.H. Vaishnav, A Query Language for a Homogeneous Temporal Database. Proc. ACM Conf. on Principles of Database Systems, 1985, 51-56.
- [Kä94] Kämpke, T., Storing and Retrieving Changes in a Sequence of Polygons. *Int. Journal of Geographical Information Systems*, vol. 8, no. 6, pp. 493-513, 1994.
- [KKR90] Kanellakis, P.C., G.M. Kuper, and P.Z. Revesz, Constraint Query Languages. Proc. 19th Symposium on Principles of Database Systems, 1990, 299-313.
- [KKR95] Kanellakis, P.C., G.M. Kuper, and P.Z. Revesz, Constraint Query Languages. *Journal of Computer and System Sciences* 51 (1995), 25-52.
- [Lo93] Lorentzos, N., The Interval-Extended Relational Model and Its Application to Valid-Time Databases. In [TCG+93], 67-91.
- [NNS97] Nabil, M., A. Ngu, and J Shepherd, Modeling Moving Objects in Multimedia Database. *Proc. of the 5th Conf. on Database Systems for Advanced Applications*, Melbourne, Australia, 1997.
- [PD95] Peuquet, D.J., and N. Duan, An Event-Based Spatiotemporal Data Model (ESTDM) for Temporal Analysis of Geographical Data. *Int. Journal of Geographical Information Systems*, vol. 9, no. 1, pp. 7-24, 1995.
- [PS85] Preparata, F.P., and M.I. Shamos, Computational Geometry: An Introduction. Springer-Verlag, New York, 1985.
- [PVV94] Paredaens, J., J. Van den Bussche, and D. Van Gucht, Towards a Theory of Spatial Database Queries. Proc. Symposium on Principles of Database Systems, Minneapolis, 1994, 279-288.
- [Pr89] Price, S., Modelling the Temporal Element in Land Information Systems. *Int. Journal of Geographical Information Systems*, vol. 3, no. 3, pp. 233-243, 1989.
- [RYG94] Raafat, H., Z. Yang and D. Gauthier, Relational Spatial Topologies for Historical Geographical Information. *Int. Journal of Geographical Information Systems*, vol. 8, no. 2, pp. 163-173, 1994.
- [Sn87] Snodgrass, R., The Temporal Query Language TQuel. ACM Transactions on Database Systems 12 (1987), 247-298.
- [SA85] Snodgrass, R., and I. Ahn, A Taxonomy of Time in Databases. Proc. ACM SIGMOD Conf. (Austin, Texas, May 1985), 236-246.
- [SH91] Svensson, P., and Z. Huang, Geo-SAL: A Query Language for Spatial Data Analysis. Proc. 2nd Intl. Symp. on Large Spatial Databases (Zürich, Switzerland, 1991), 119-140.
- [SS87] Segev, A., and A. Shoshani, Logical Modeling of Temporal Data. Proc. ACM SIGMOD Conf., San Francisco, 1987, 454-466.
- [SV89] Scholl, M., and A. Voisard, Thematic Map Modeling. Proc. 1st Intl. Symp. on Large Spatial Databases, Santa Barbara, 1989, 167-190.
- [SWC+97] Sistla, A.P., O. Wolfson, S. Chamberlain, and S. Dao, Modeling and Querying Moving Objects. Proc. IEEE Intl. Conf. on Data Engineering (Birmingham, U.K., 1997), 422-432.
- [TCG+93] Tansel, A.U., J. Clifford, S. Gadia, S. Jajodia, A. Segev, and R. Snodgrass (eds.), Temporal Databases: Theory, Design, and Implementation. Benjamin/Cummings Publishing Company, 1993.
- [VGV95] Vandeurzen, L., M. Gyssens, and D. Van Gucht, On the Desirability and Limitations of Linear Spatial Database Models. Proc. Intl. Symp. on Large Spatial Databases (Portland, Maine, 1995), 14-28.
- [VTS97] Vazirgiannis, M., Y. Theodoridis and T. Sellis, Spatio-Temporal Composition and Indexing for Large Multimedia Applications. To appear in *Multimedia Systems*, 1997.
- [Wo94] Worboys, M.F., A Unified Model for Spatial and Temporal Information. *The Computer Journal*, vol. 37, no. 1, pp. 27-34, 1994.
- [YC93] Yeh, T.S., and B. de Cambray, Time as a Geometric Dimension for Modeling the Evolution of Entities: A 3D Approach. 2nd Int. Conf. on Integrating GIS and Environmental Modeling, 1993.
- [YC95] Yeh, T.S., and B. de Cambray, Modeling Highly Variable Spatio-Temporal Data. 6th AustraliAsian Database Conf., p. 221-230, 1995.